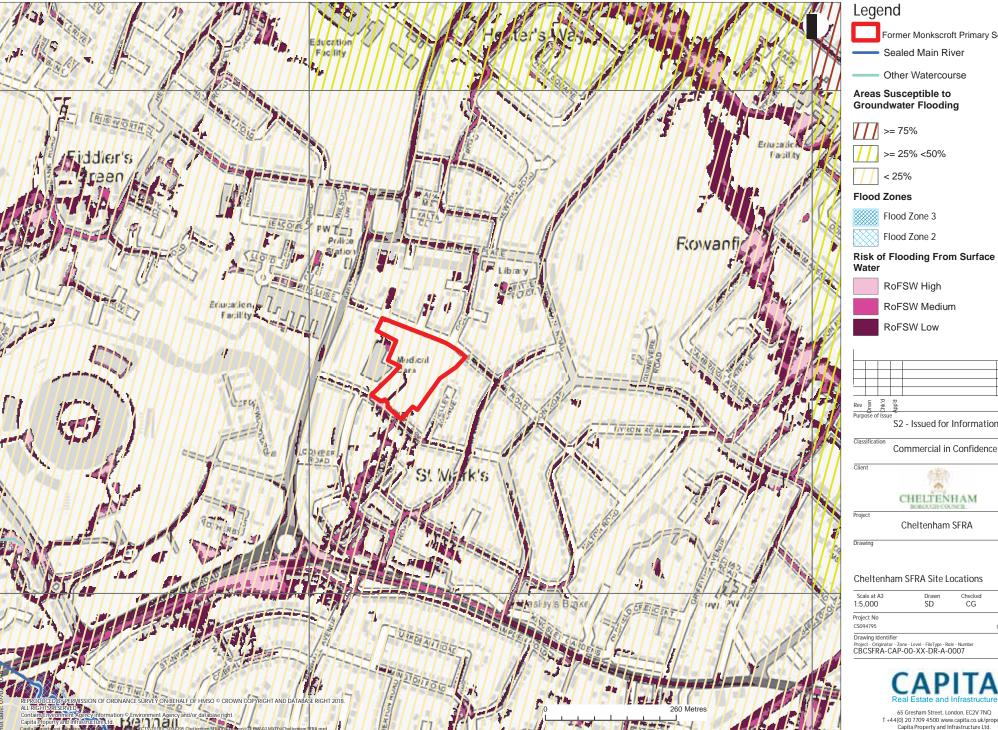




Commercial in Confidence

Scale at A3 1:5,000	Drawn SD	Checked CG	Approved JS
Project No CS094795			Date 07/02/2018
Drawing Identifier Project - Originator - Zor CBCSFRA-CAP-			Revision PO1



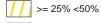


Former Monkscroft Primary School

Sealed Main River

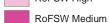
Other Watercourse

Groundwater Flooding






RoFSW High







S2 - Issued for Information

Commercial in Confidence

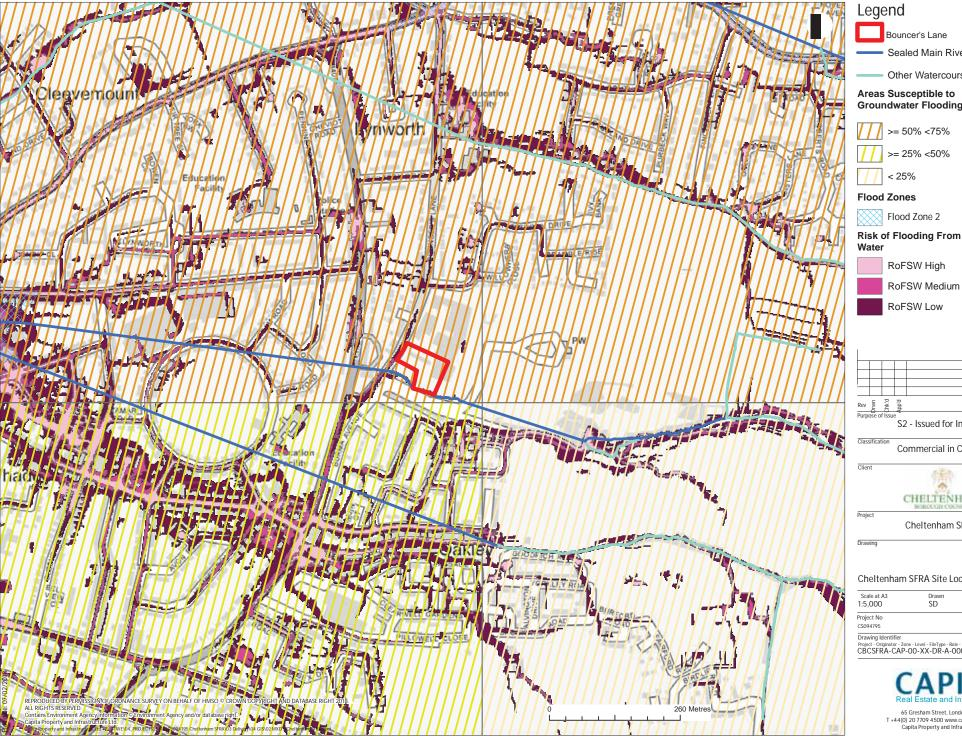


Cheltenham SFRA

Cheltenham SFRA Site Locations

Scale at A3 1:5,000	Drawn SD	Checked CG	Approved JS
Project No			Date
CS094795			07/02/2018





Bouncer's Lane

Sealed Main River

Other Watercourse

Groundwater Flooding






Flood Zones

Flood Zone 2

Risk of Flooding From Surface

RoFSW High

RoFSW Low



S2 - Issued for Information

Commercial in Confidence

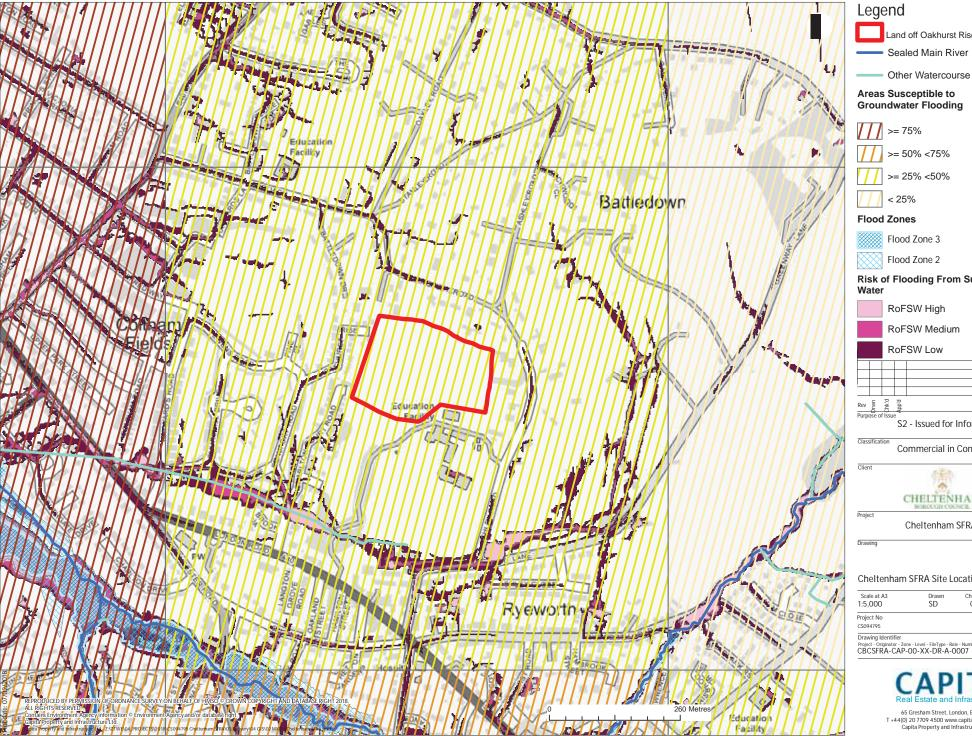


Cheltenham SFRA

Cheltenham SFRA Site Locations

Scale at A3 1:5,000	Drawn SD	Checked CG	Approved JS
Project No			Date
CS094795			07/02/2018







Land off Oakhurst Rise



Sealed Main River

Areas Susceptible to

>= 75%












Risk of Flooding From Surface







S2 - Issued for Information

Commercial in Confidence

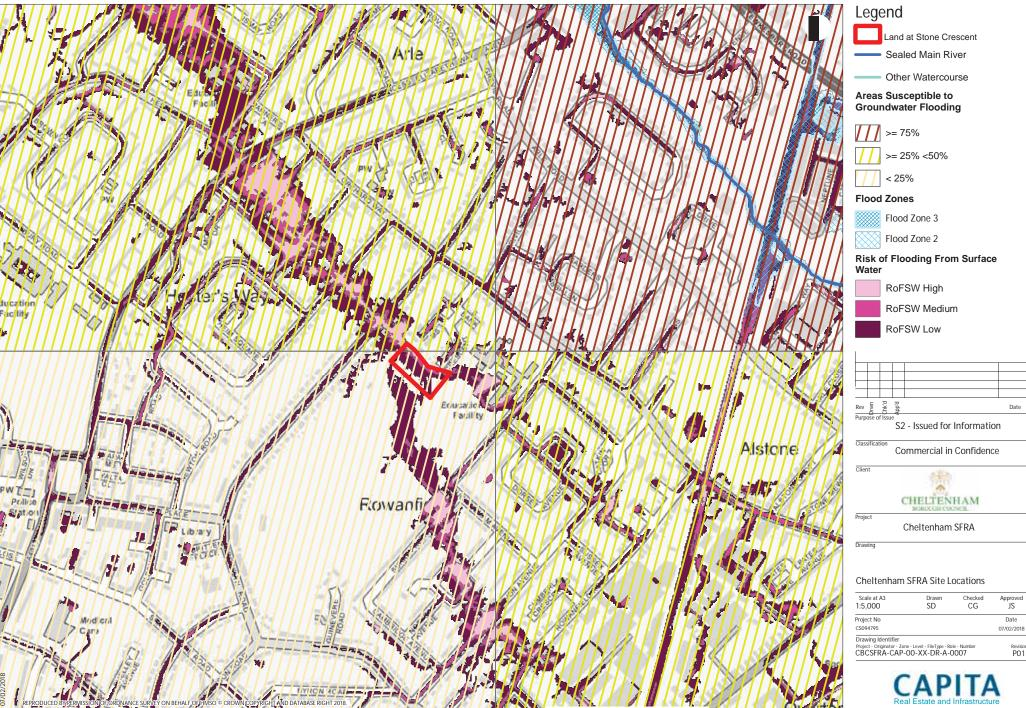
CHELTENHAM

Cheltenham SFRA

Cheltenham SFRA Site Locations

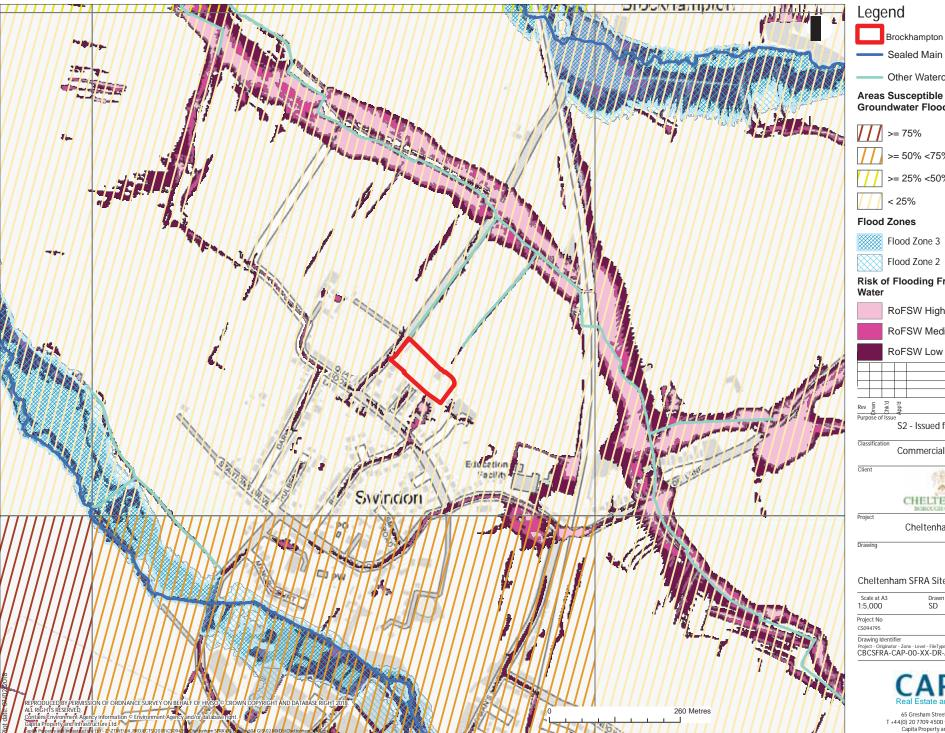
Scale at A3 1:5,000	Drawn SD	Checked CG	Approved JS
Project No			Date
CS094795			07/02/2018







JS



Brockhampton Lane

Sealed Main River

Other Watercourse

Areas Susceptible to Groundwater Flooding








Risk of Flooding From Surface







S2 - Issued for Information

Commercial in Confidence

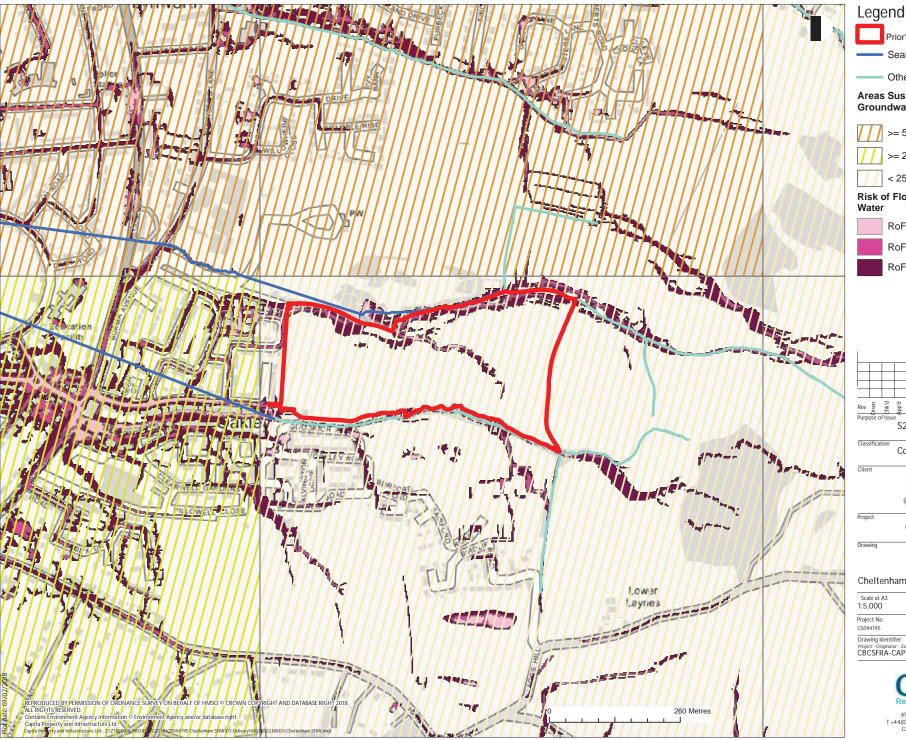


Cheltenham SFRA

Cheltenham SFRA Site Locations

Scale at A3 1:5,000	Drawn SD	Checked CG	Approved JS
Project No			Date
CS094795			07/02/2018







Prior's Farm Fields

Sealed Main River

Other Watercourse

Areas Susceptible to Groundwater Flooding

>= 50% <75%

>= 25% <50%

< 25%

Risk of Flooding From Surface

RoFSW High

RoFSW Medium

RoFSW Low



S2 - Issued for Information

Commercial in Confidence

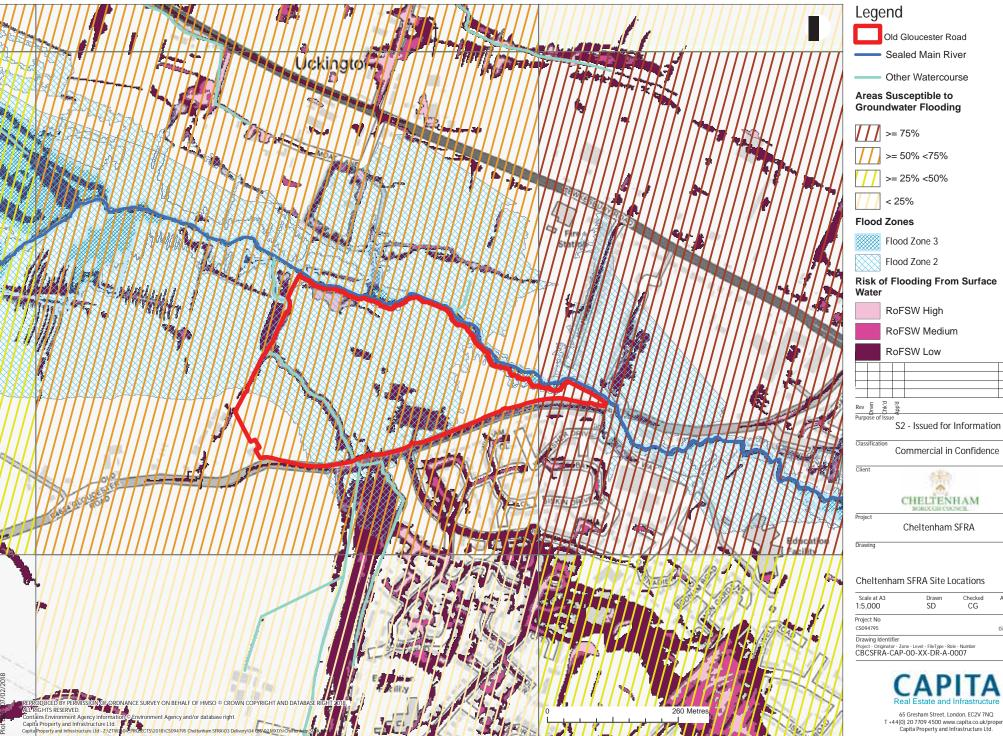



Cheltenham SFRA

Cheltenham SFRA Site Locations

Scale at A3 1:5,000	Drawn SD	Checked CG	Approved JS
Project No			Date
CS094795			07/02/2018



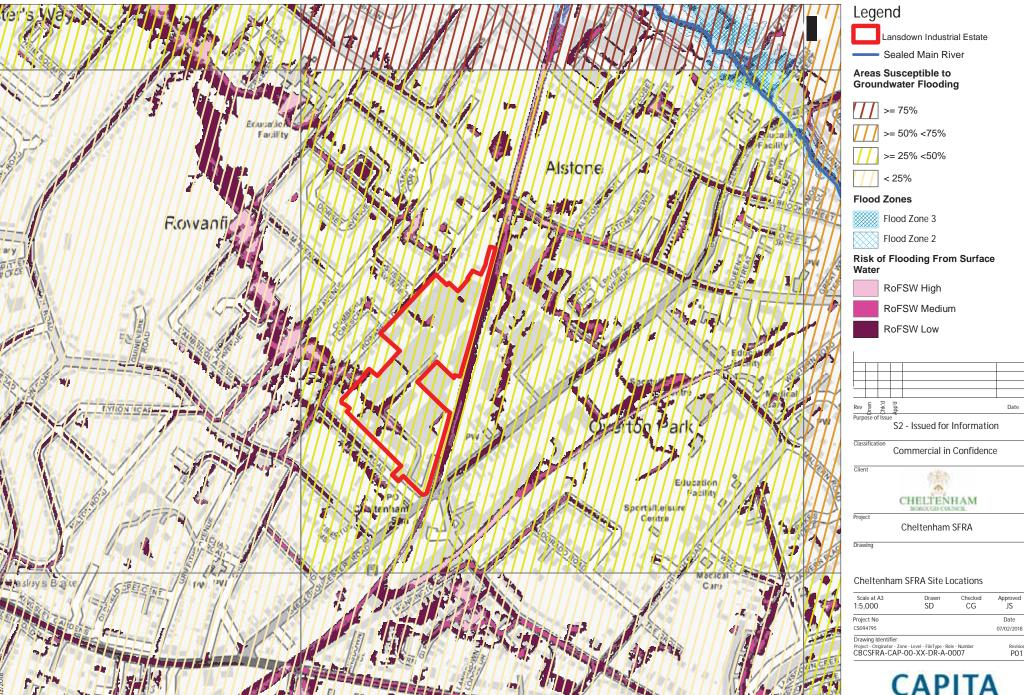




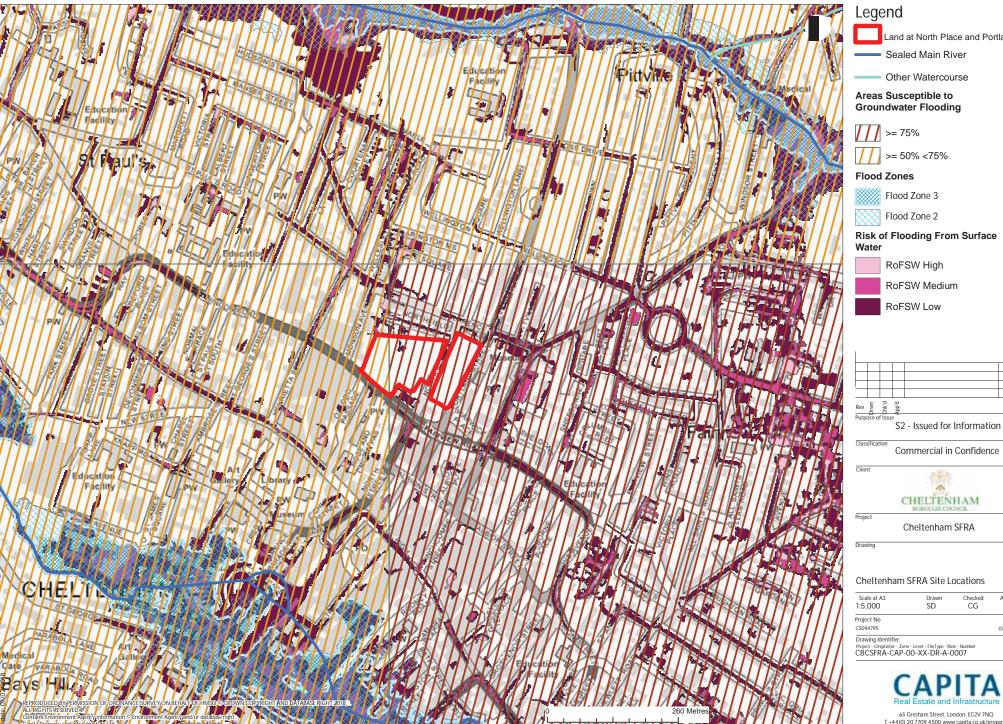
Commercial in Confidence

Scale at A3 1:5,000	Drawn SD	Checked CG	Approved JS
Project No			Date
CS094795			07/02/2018










Land at North Place and Portland Street

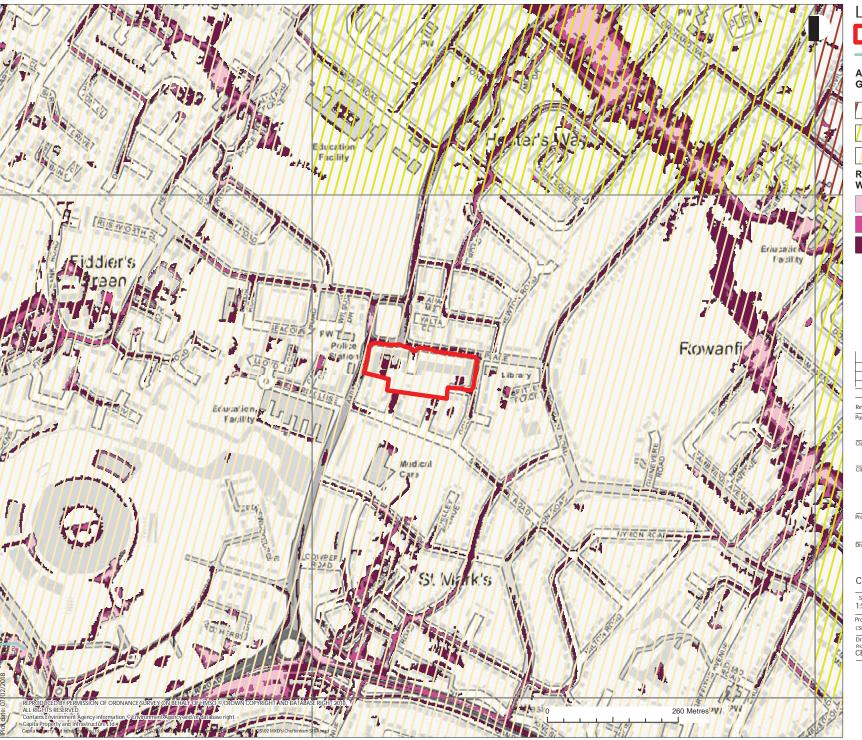


Commercial in Confidence



Scale at A3	Drawn	Checked	Approved
1:5,000	SD	CG	JS
Project No			Date
CS094795			07/02/2018





Legend

Coro

Coronation Square

Other Watercourse

Areas Susceptible to Groundwater Flooding

>= 75%

>= 25% <50%

< 25%

Risk of Flooding From Surface Water

RoFSW High

RoFSW Medium

RoFSW Low



S2 - Issued for Information

Classification

Commercial in Confidence

Client



roject

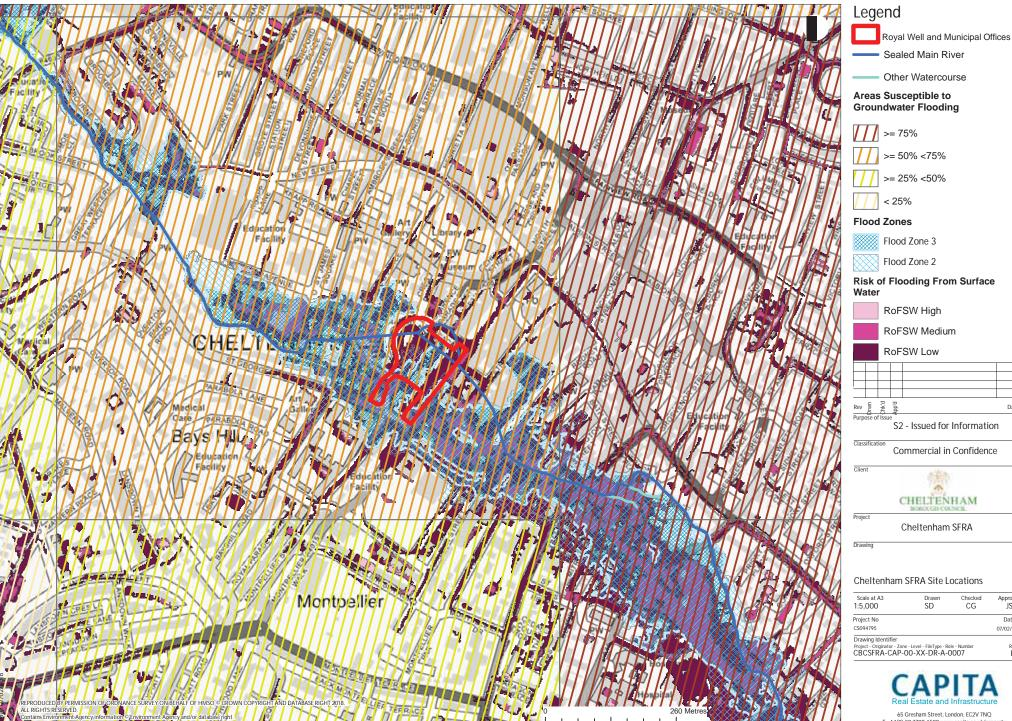
Cheltenham SFRA

rawing

Cheltenham SFRA Site Locations

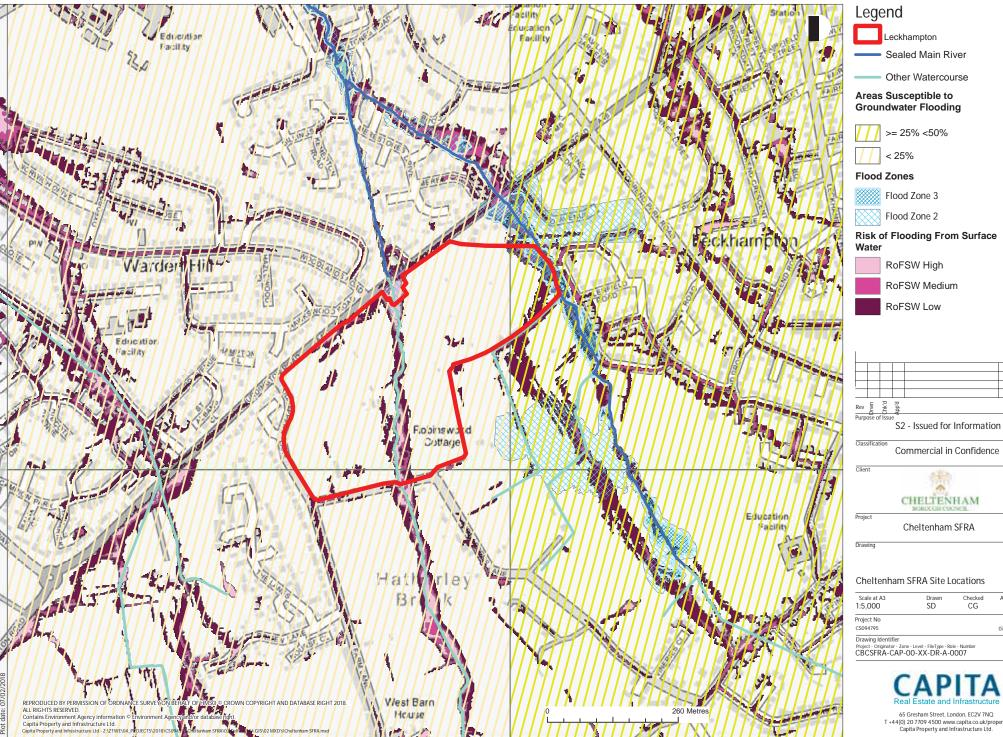
Scale at A3 1:5,000	Drawn SD	Checked CG	Approved JS
Project No			Date
CS094795			07/02/2018







Date 07/02/2018



64 GIS\02 MXD's\Cheltenham SFRA.mxd



Scale at A3 1:5,000	Drawn SD	Checked CG	Approved JS
Project No			Date
CS094795			07/02/2018

