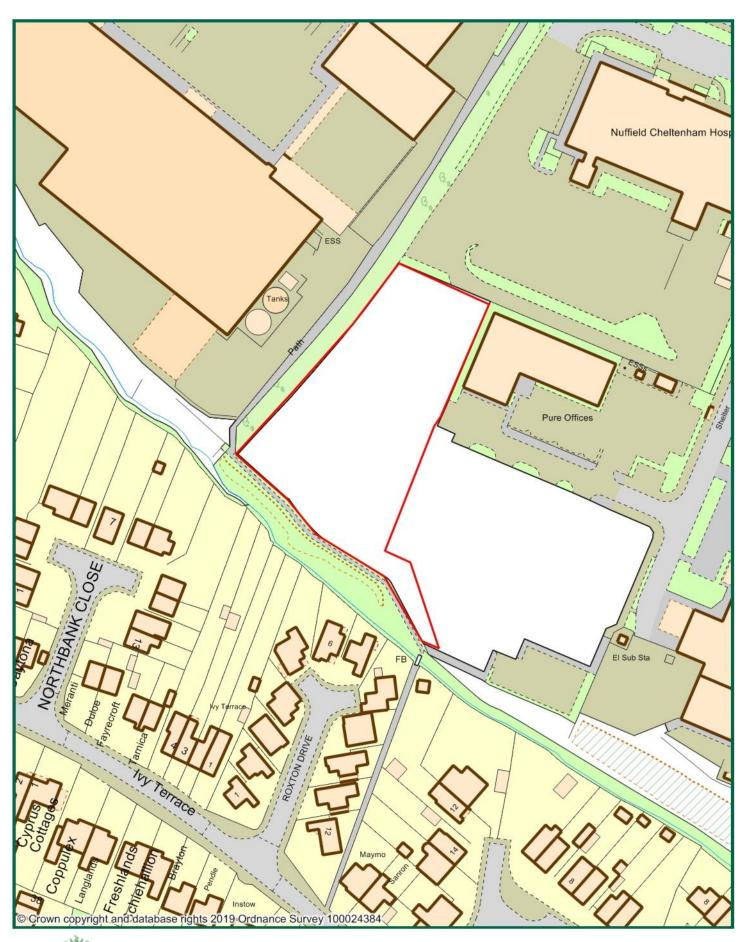




Policy EM1: Land south of Jessop Avenue, Town Centre (E1)

1:1000

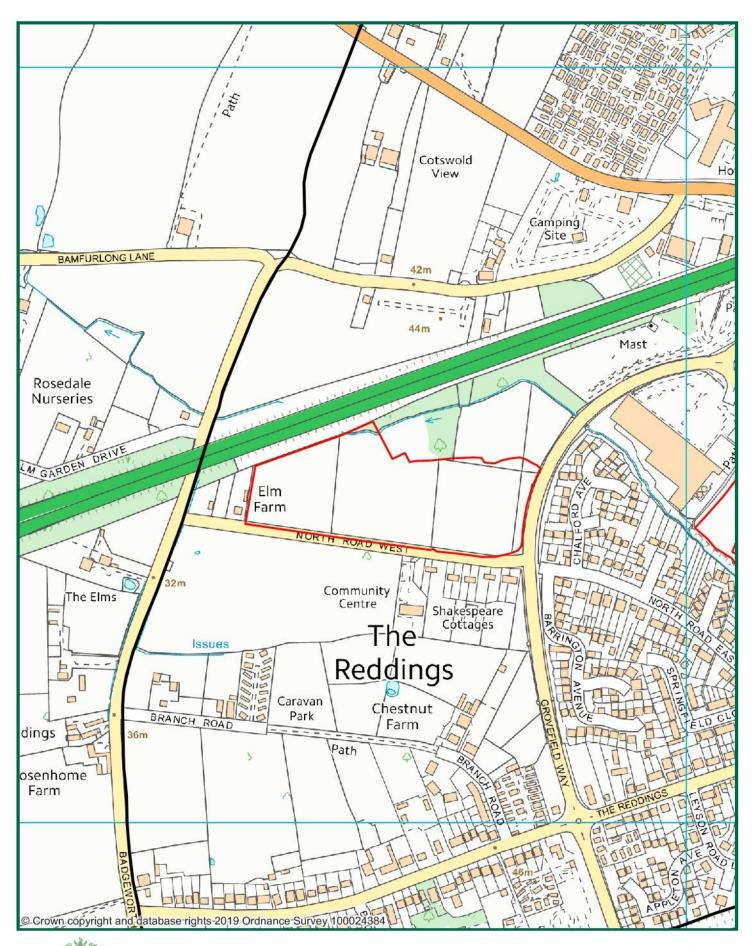






Policy EM1: Land adjacent to B&Q, The Reddings (E2)



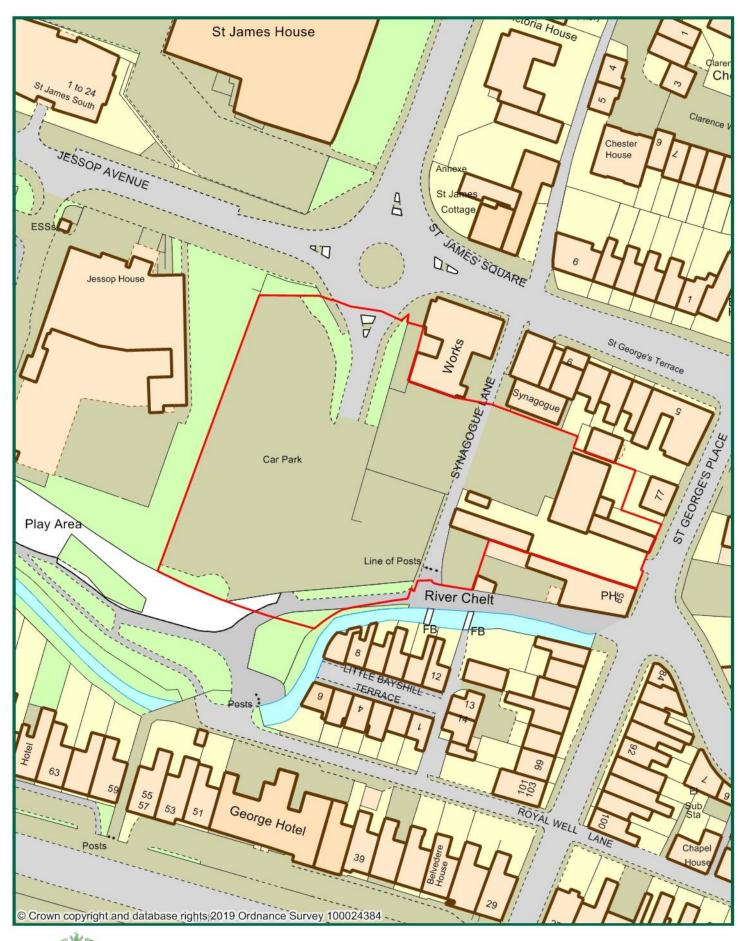




Policy EM1: Land north-west of Grovefield Way, The Reddings (E3)

1:5000



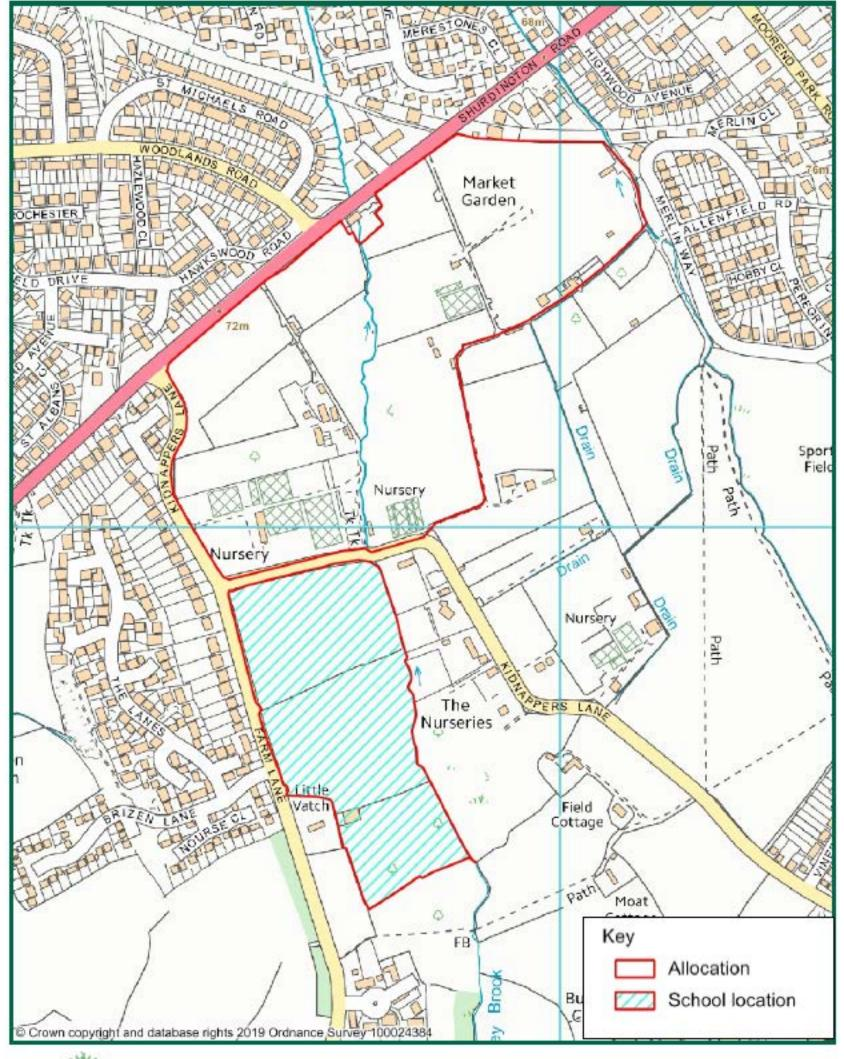




Policy EM1: Chelt Walk (E4)

1:1000





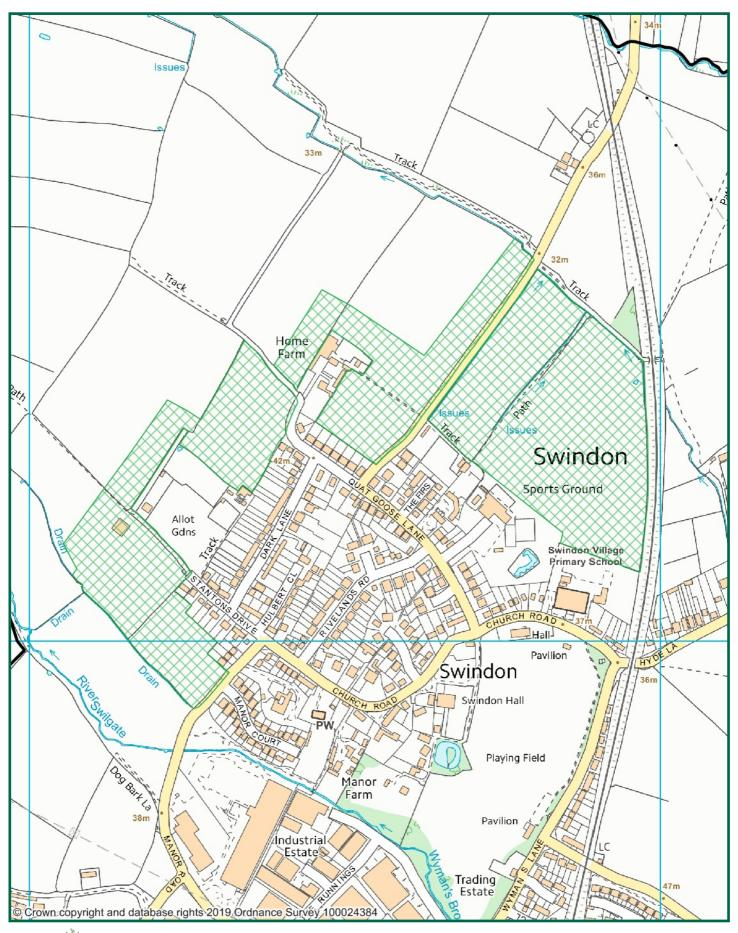


Policy H2: Leckhampton (MD5)

1:5000

19 July 2019





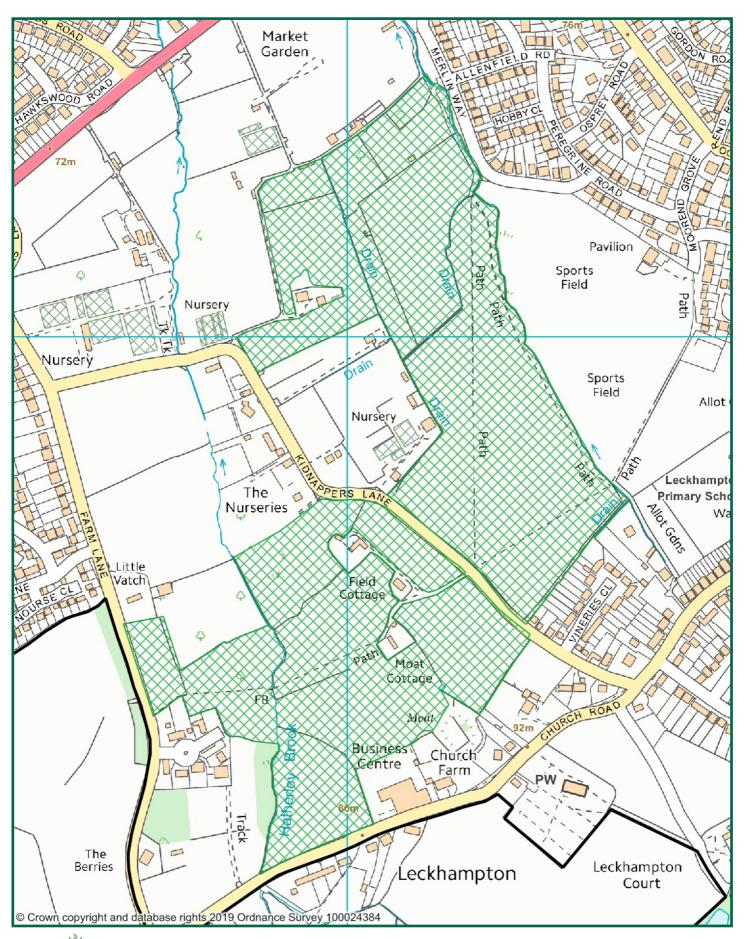


Policy GI1: Local Green Space at Swindon Village

1:6000

01 October 2019







Policy GI1: Local Green Space at Leckhampton

1:5000

01 October 2019

