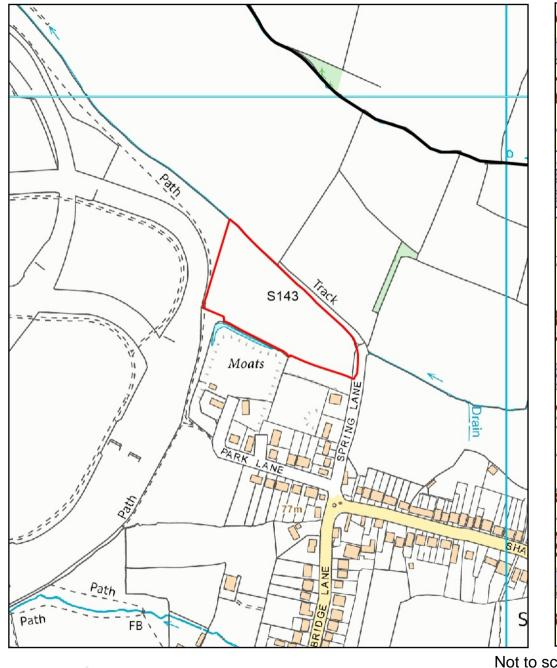




 \mathbb{N}

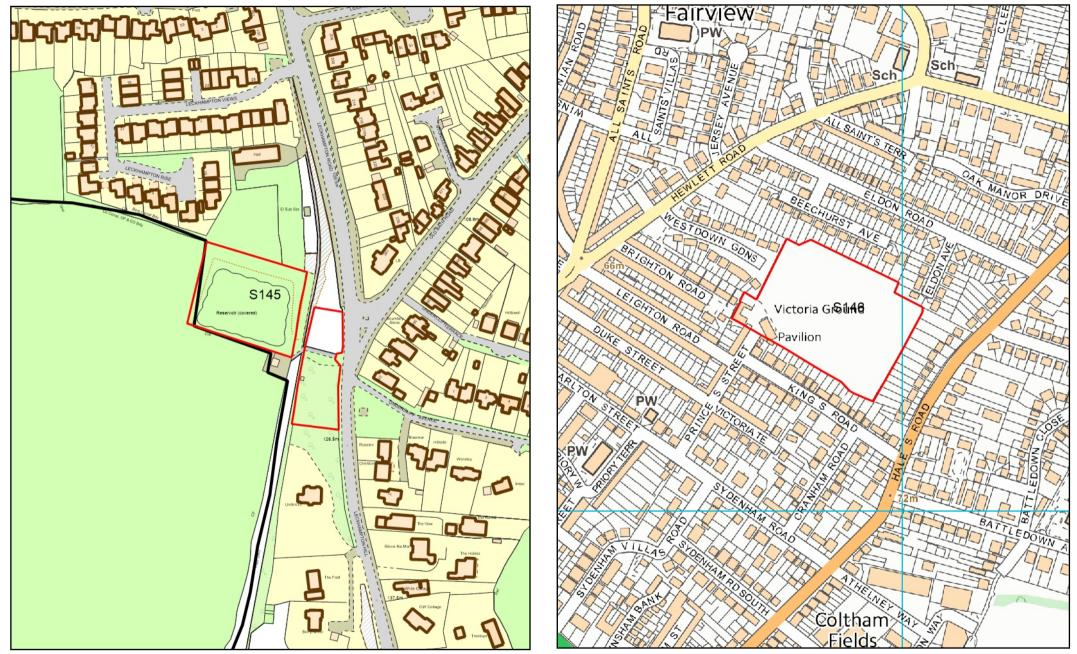






Not to scale



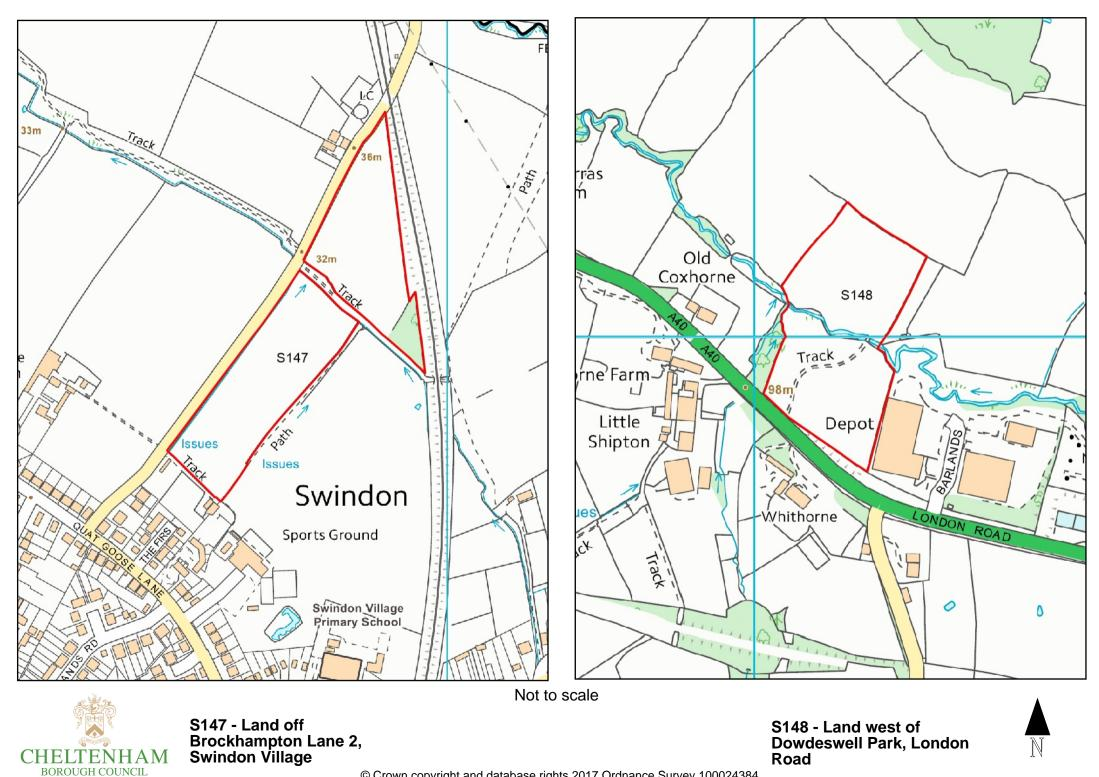


Not to scale



S145 - Former Leckhampton reservoir S146 - Victoria Ground, Prince's Street

© Crown copyright and database rights 2017 Ordnance Survey 100024384



© Crown copyright and database rights 2017 Ordnance Survey 100024384







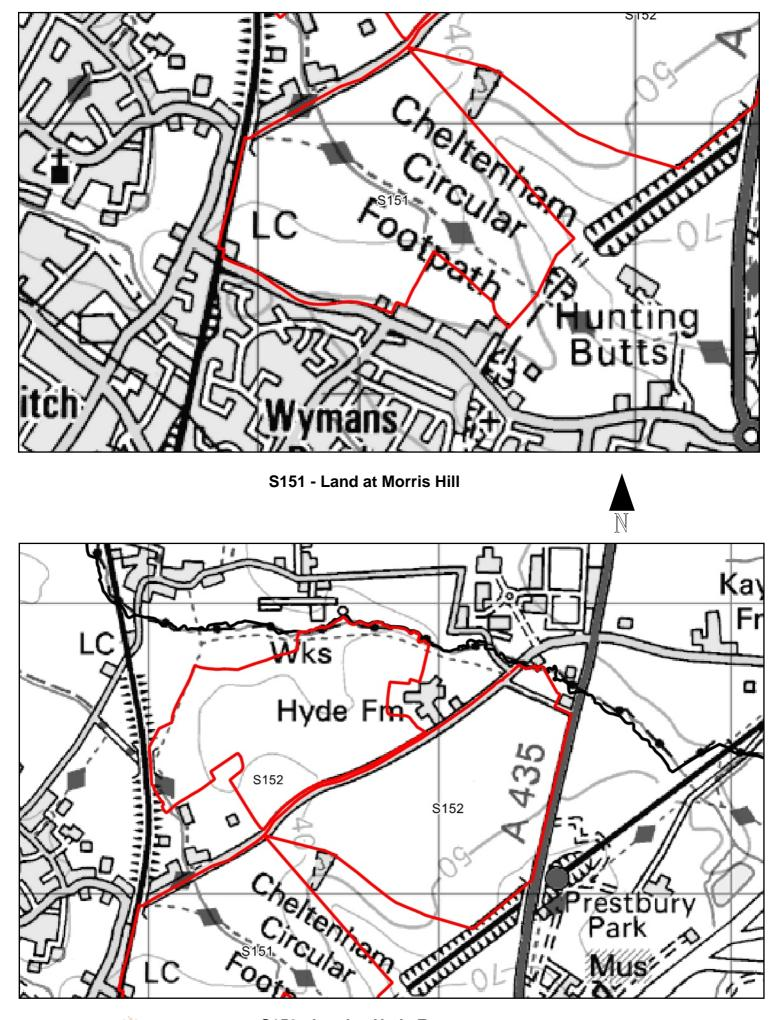
S149 - The Maples, The Reddings

Not to scale

S150 - Land & buildings at Mauds Elm, 320 Swindon Road

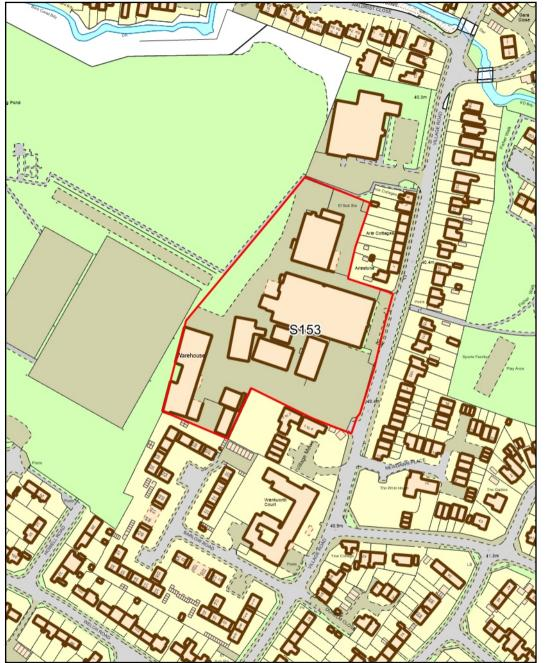


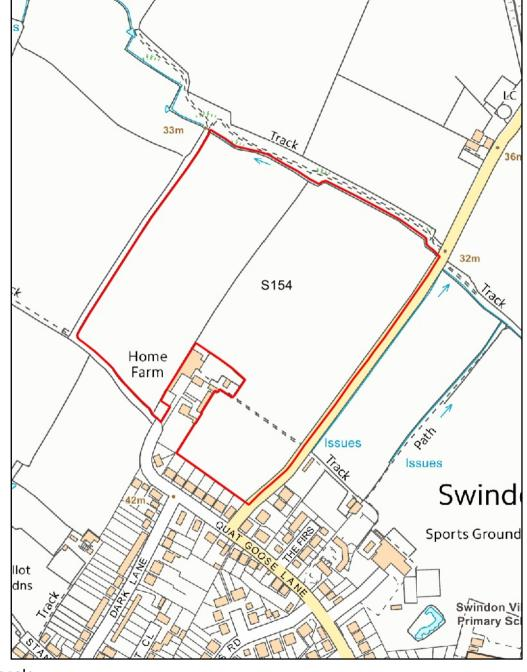
 $\ensuremath{\textcircled{C}}$ Crown copyright and database rights 2017 Ordnance Survey 100024384





S152 - Land at Hyde Farm (east and west)



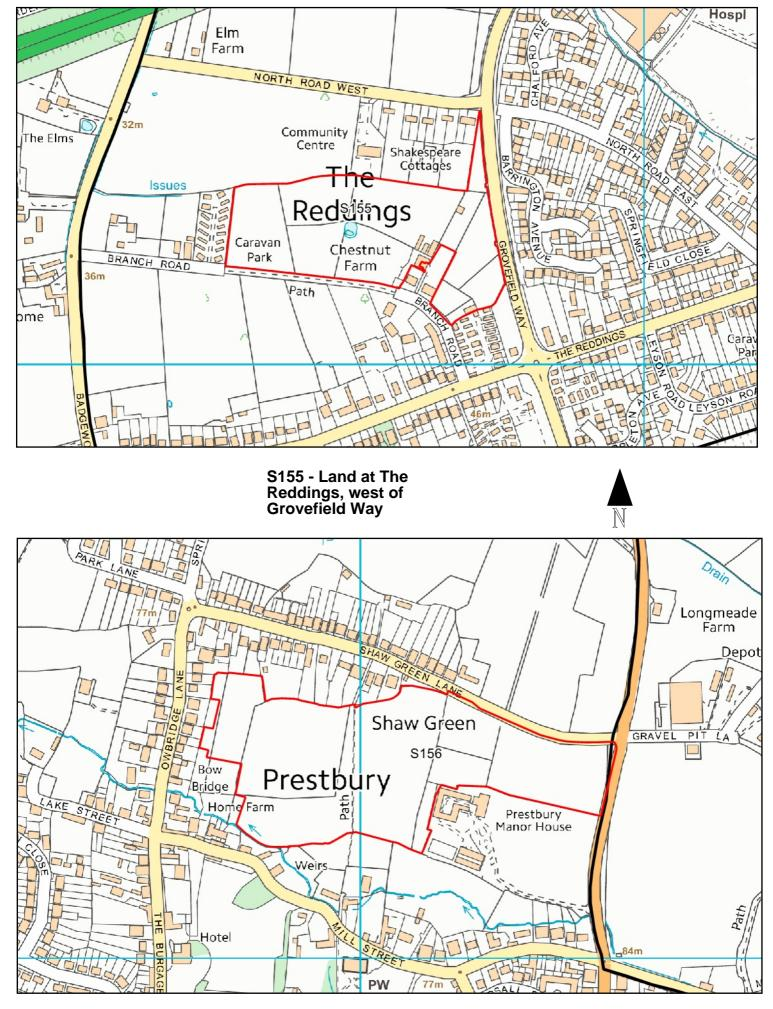


Not to scale



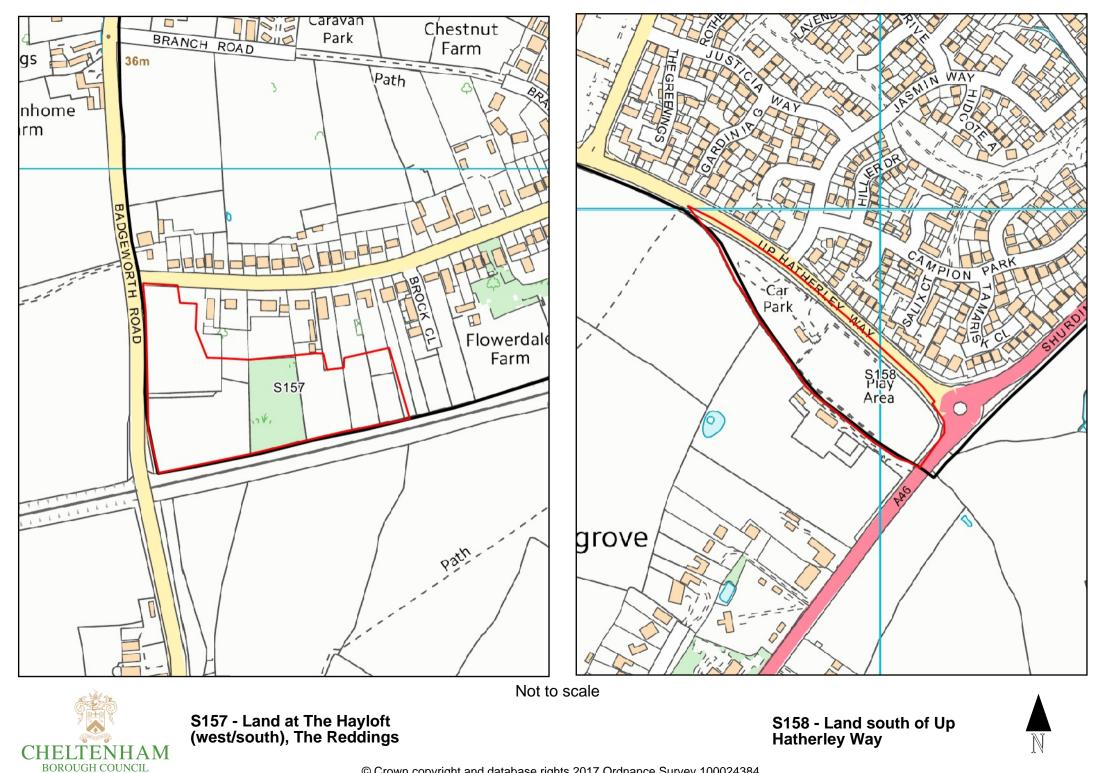
S153 - Douglas Equipment, Village Road







S156 - Land at Shaw Green Lane, Prestbury



[©] Crown copyright and database rights 2017 Ordnance Survey 100024384